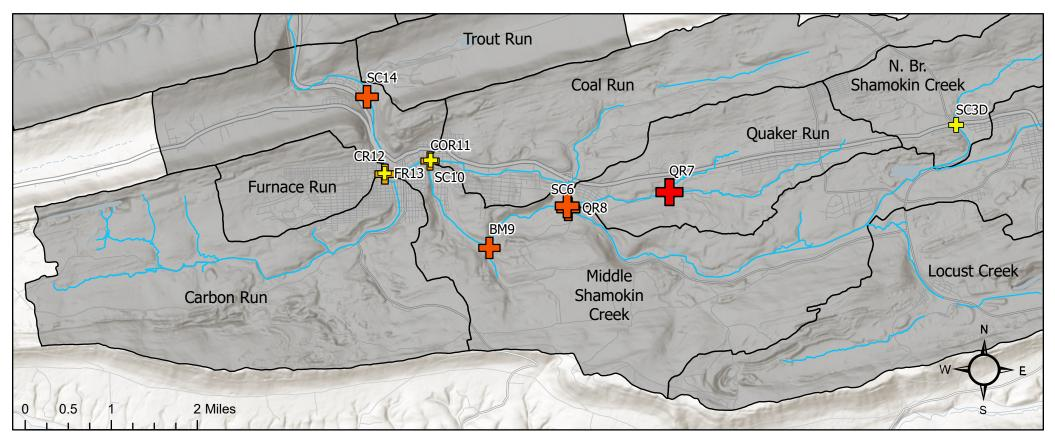
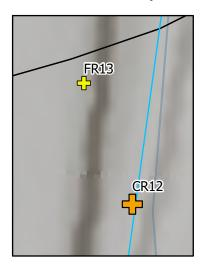
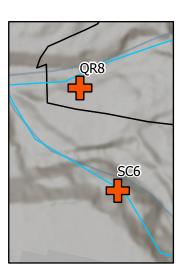
Shamokin Creek Watershed Low Baseflow Stream Iron Concentration



Zoomed in Maps







USGS Stream Locations

August 1999 iron (mg/L)

- **+** 0.07 2.7
- **4** 2.7 11.0
- **+** 11.0 17.0
- **+** 17.0 22.0
- Mining Streams
- subwatersheds